Kent SACRE November 2023

https://www.ons.gov.uk/

Table 2: 2021 Religion -	All usual								Other	Not
percentages	residents	No religion	Christian	Buddhist	Hindu	Jewish	Muslim	Sikh	religion	answered
England &										
Wales	100.0%	37.2%	46.2%	0.5%	1.7%	0.5%	6.5%	0.9%	0.6%	6.0%
Kent	100.0%	40.9%	48.5%	0.6%	1.2%	0.1%	1.6%	0.8%	0.6%	5.8%
Ashford	100.0%	40.7%	47.6%	1.0%	2.0%	0.1%	1.6%	0.1%	1.2%	5.7%
Canterbury	100.0%	42.0%	46.6%	0.6%	0.8%	0.2%	1.8%	0.2%	0.7%	7.0%
Dartford	100.0%	36.5%	48.1%	0.6%	3.8%	0.1%	3.5%	1.7%	0.4%	5.3%
Dover	100.0%	42.4%	49.6%	0.5%	0.6%	0.1%	0.6%	0.1%	0.6%	5.5%
Folkestone &										
Hythe	100.0%	41.8%	48.0%	1.0%	1.5%	0.1%	1.0%	0.0%	0.9%	5.7%
Gravesham	100.0%	32.1%	49.2%	0.3%	1.4%	0.1%	3.1%	8.0%	0.6%	5.2%
Maidstone	100.0%	40.1%	49.3%	0.8%	1.4%	0.1%	1.9%	0.2%	0.6%	5.7%
Sevenoaks	100.0%	39.5%	51.8%	0.4%	0.7%	0.2%	0.9%	0.2%	0.3%	5.9%
Swale	100.0%	45.3%	47.2%	0.3%	0.4%	0.1%	1.0%	0.1%	0.4%	5.1%
Thanet	100.0%	44.1%	46.7%	0.4%	0.6%	0.2%	1.5%	0.1%	0.6%	5.8%
Tonbridge &										
Malling	100.0%	42.8%	48.7%	0.3%	0.9%	0.1%	1.0%	0.2%	0.4%	5.6%
Tunbridge Wells	100.0%	40.3%	49.7%	0.4%	1.0%	0.2%	1.7%	0.1%	0.5%	6.3%

Kent



Population 1,576,100

56,490,000 people in England Rounded to the nearest 100 people

Religion

Kent (England)

No religion 40.9% (36.7%)

Christian 48.5% (46.3%)

Buddhist 0.6% (0.5%)

Hindu 1.2% (1.8%)

Jewish 0.1% (0.5%)

Muslim 1.6% (6.7%)

Sikh 0.8% (0.9%)

Other religion 0.6% (0.6%)

Not answered 5.8% (6.0%)

% of all people

Schoolchildren and fulltime students

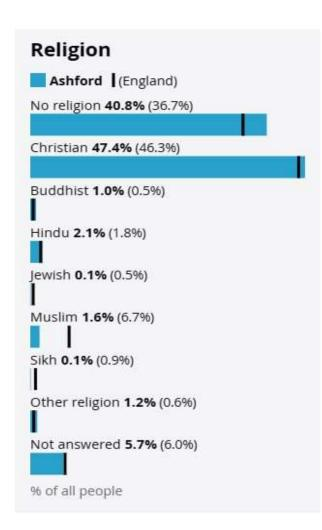


Ashford



Population 127,300

56,490,000 people in England Rounded to the nearest 100 people



Canterbury

Area map



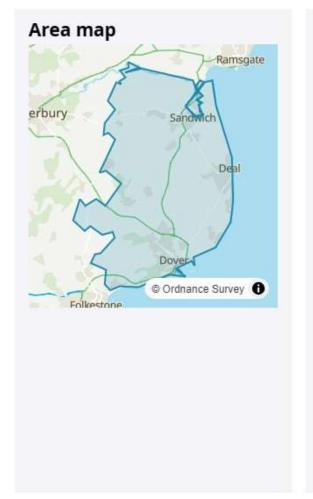
Population 113,400

people

56,490,000 people in England Rounded to the nearest 100 people

Religion Canterbury (England) No religion 41.8% (36.7%) Christian 45.5% (46.3%) Buddhist 0.7% (0.5%) Hindu 1.0% (1.8%) Jewish 0.2% (0.5%) Muslim 2.3% (6.7%) Sikh 0.2% (0.9%) Other religion 0.8% (0.6%) Not answered 7.5% (6.0%) % of all people

Dover



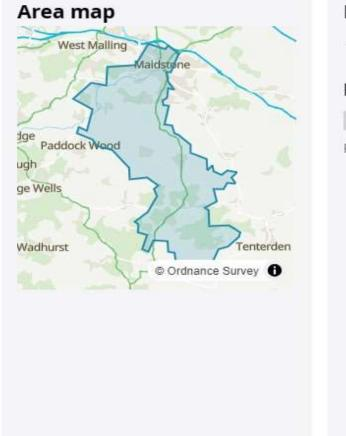
Population 116,400

people

56,490,000 people in England Rounded to the nearest 100 people

Religion Dover (England) No religion 42.4% (36.7%) Christian 49.6% (46.3%) Buddhist 0.5% (0.5%) Hindu 0.6% (1.8%) Jewish 0.1% (0.5%) Muslim 0.6% (6.7%) Sikh 0.1% (0.9%) Other religion 0.6% (0.6%) Not answered 5.5% (6.0%) % of all people

Maidstone and The Weald



Population 113,200

people

56,490,000 people in England Rounded to the nearest 100 people

Religion
Maidstone and The Weald
(England)
No religion 39.3% (36.7%)
Christian 49.1% (46.3%)
Buddhist 0.9% (0.5%)
Hindu 1.7% (1.8%)
Jewish 0.1% (0.5%)
Muslim 2.2% (6.7%)
Sikh 0.1% (0.9%)
Other religion 0.8% (0.6%)
Not answered 5.9% (6.0%)
% of all people

Sevenoaks



Population 97,600

people

56,490,000 people in England Rounded to the nearest 100 people

Religion Sevenoaks (England) No religion 39.6% (36.7%) Christian 51.6% (46.3%) Buddhist 0.4% (0.5%) Hindu 0.7% (1.8%) Jewish 0.2% (0.5%) Muslim 1.0% (6.7%) Sikh 0.2% (0.9%) Other religion 0.3% (0.6%) Not answered 5.9% (6.0%) % of all people

Thanet

Area map Aar gate culver Lydden Broadstairs Nicholas at Wade Acol Manston Monkton Thitty Way Ramsgate West Stourmouth Elmstone Cooper Street Shatterling Ash im S © Ordnance Survey Ramsole

Population 140,600

eopie

56,490,000 people in England Rounded to the nearest 100 people

Religion Thanet (England) No religion 44.1% (36.7%) Christian 46.7% (46.3%) Buddhist 0.4% (0.5%) Hindu 0.6% (1.8%) Jewish 0.2% (0.5%) Muslim 1.5% (6.7%) Sikh 0.1% (0.9%) Other religion 0.6% (0.6%) Not answered 5.8% (6.0%) % of all people

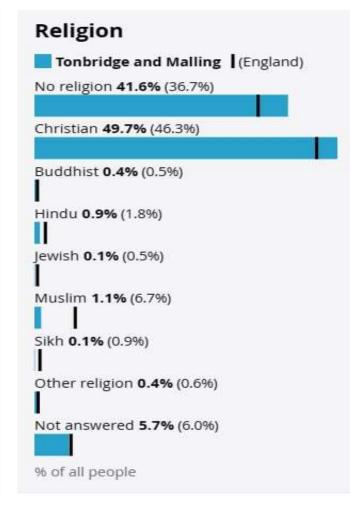
Tonbridge and Malling



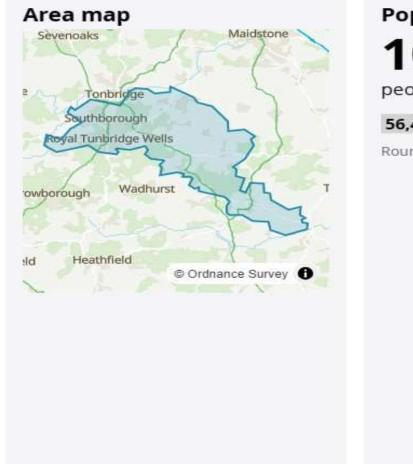
Population **107,400**

people

56,490,000 people in England Rounded to the nearest 100 people



Tunbridge Wells



Population 105,400

people

56,490,000 people in England Rounded to the nearest 100 people

Religion Tunbridge Wells (England) No religion 40.6% (36.7%) Christian 49.3% (46.3%) Buddhist 0.4% (0.5%) Hindu 1.0% (1.8%) Jewish 0.2% (0.5%) Muslim 1.8% (6.7%) Sikh 0.1% (0.9%) Other religion 0.5% (0.6%) Not answered 6.2% (6.0%) % of all people

Dartford

Area map Grays Tilbun Swanscombe Graves Coldbow Joycan's Wood Bean Darenth " Ruxley. nextable Hook Green South Darenth. Swanley Horton Kirby Longflord Hill Crockenhill Famingham He Eynsford Meophan Fawkham Green Maplescombe Ash Priestwo Maypo idley Harve matto West Kine © Ordnance Survey Halstead 0 30 Woodismaa chalt Poun + ANTI-LINE

Population 122,700 people

Rounded to the nearest 100 people

Religion Dartford (England) No religion 36.4% (36.7%) Christian 48.5% (46.3%) Buddhist 0.6% (0.5%) Hindu 3.7% (1.8%) Jewish 0.1% (0.5%) Muslim 3.4% (6.7%) Sikh 1.7% (0.9%) Other religion 0.4% (0.6%) Not answered 5.3% (6.0%) % of all people

Source: Office for National Statistics - Census 2021

56,490,000 people in England

Medway

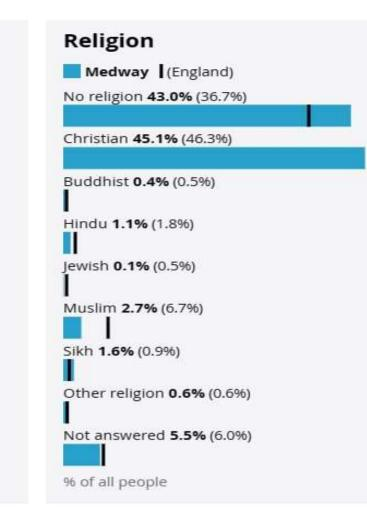
Area map



Population 279,800

people

56,490,000 people in England Rounded to the nearest 100 people



Gravesham

Area map



Population 106,900

people

56,490,000 people in England Rounded to the nearest 100 people

